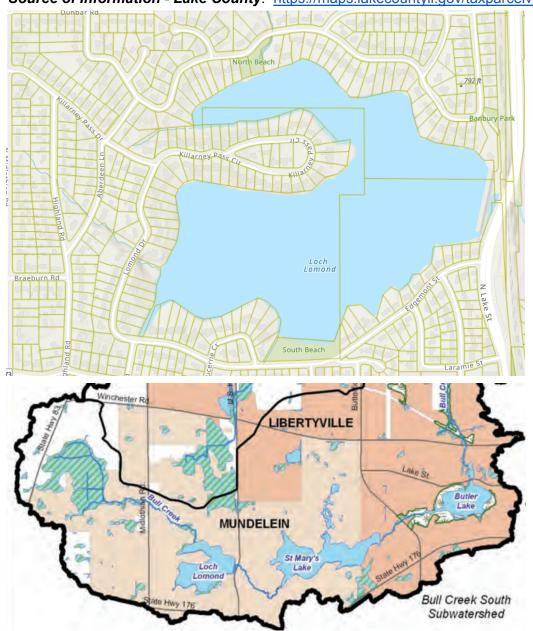
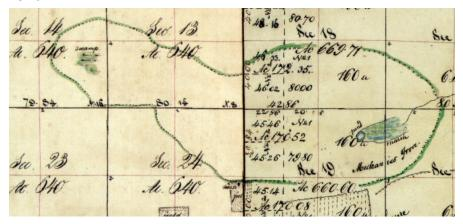


Loch Lomond History via Maps 1840-2022

LLPOA Lake Committee - 2023

Source of Information - Lake County: https://maps.lakecountyil.gov/taxparcelviewer/

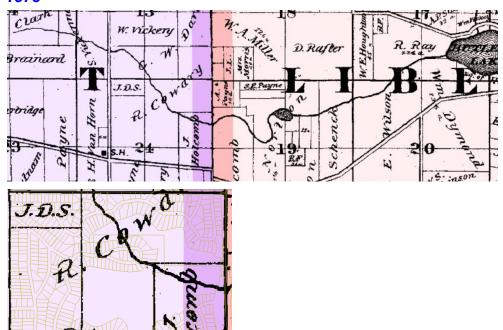






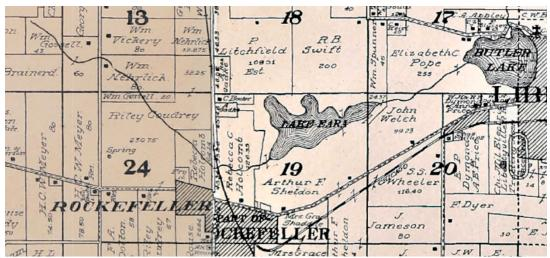









Holcomb



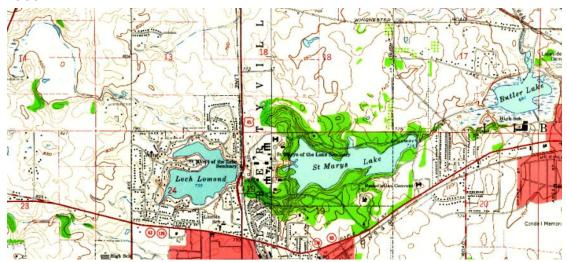


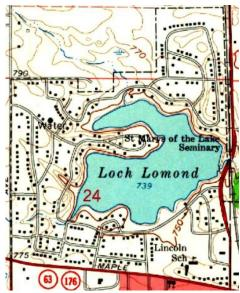






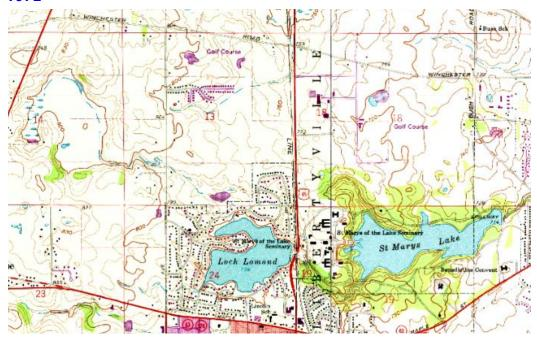

















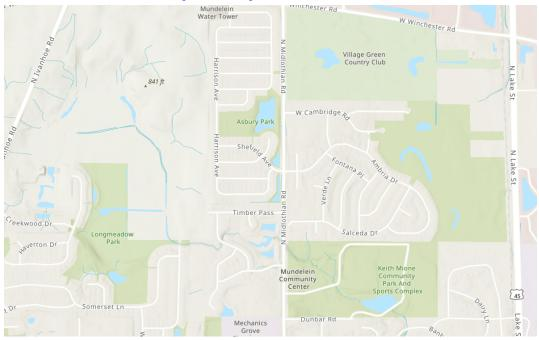






Water Inlets to Loch Lomond

Bull Creek is the Primary and Major Inlet of Water



Bull Creek West of Longmeadow



Bull Creek Longmeadow to Midlothian Road



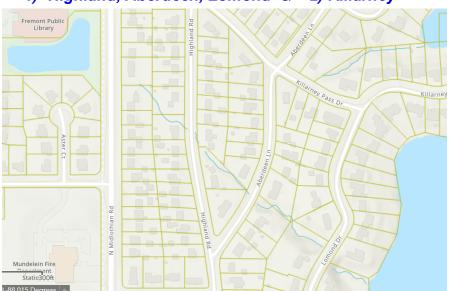
Bull Creek in Community Park



Bull Creek in Community Park to North Beach Inlet



Library Retention Pond - Under Midlothian to:
1) Highland, Aberdeen, Lomond & 2) Killarney



Firth and West Side of South Beach



Bull Creek Exit Over Dam, and Under Route 45 to St. Mary Lake

